THE MISSISSIPPI EMERGENCY MANAGEMENT AGENCY'S

DISASIFIED GUIDE



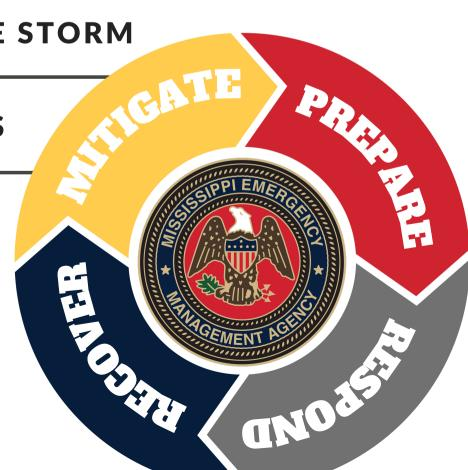






TABLE OF CONTENTS

- 2 PLAN AND PREPARE
- **8** HURRICANES
- 14 SEVERE STORMS
- 20 ADDITIONAL HAZARDS
- 26 AFTER THE STORM
- 33 CONTACTS



PIAN AND PREPARE





IN A DISASTER, IT MAY BE AS LONG AS 72 HOURS BEFORE FIRST RESPONDERS ARE ABLE TO ASSIST YOU. YOU SHOULD BE PREPARED TO SURVIVE FOR A MINIMUM OF 3 DAYS WITH YOUR OWN DISASTER SUPPLY KIT

BUILD A DISASTER SUPPLY KIT



3 DAY SUPPLY OF NON-PERISHABLE FOOD



3 DAY SUPPLY OF BOTTLED WATER



FLASHLIGHT



PORTABLE RADIO



EXTRA BATTERIES



PHONE CHARGER



FIRST AID KIT & MEDICATION



EXTRA CASH



PET FOOD & SUPPLIES



FACE MASKS



PERSONAL HYGIENE ITEMS



IMPORTANT DOCUMENTS



— THINGS TO CONSIDER WHEN — BUILDING YOUR DISASTER SUPPLY KIT

- EACH PERSON SHOULD HAVE ONE GALLON OF WATER PER DAY
 - A family of four should have at least 12 gallons of water on hand to last three days. If you have pets, make sure to include extra water for them.
- PACK ENOUGH FOOD TO COVER BREAKFAST, LUNCH AND DINNER FOR EACH PERSON IN YOUR FAMILY FOR AT LEAST THREE DAYS
- IF YOU HAVE A SMALL CHILD, PETS, A SPECIAL DIET OR ANY SPECIAL MEDICAL NEEDS, TAKE THAT INTO ACCOUNT WHEN BUILDING YOUR KIT
- USE A WATERPROOF BAG TO STORE IMPORTANT DOCUMENTS
- STORE EVERYTHING IN A SINGLE BIN TO KEEP YOUR DISASTER SUPPLY KIT ITEMS TOGETHER

SCAN THE QR CODE TO WATCH MEMA'S DISASTER SUPPLY KIT VIDEO



DEVELOP A COMMUNICATION PLAN

ESTABLISH A WAY TO GET IN TOUCH WITH LOVED ONES

ARE YOU

PLACE IN READY?

- DESIGNATE AN EMERGENCY MEETING PLACE IN THE EVENT YOUR FAMILY BECOMES SEPARATED
- APPOINT A FRIEND OR FAMILY MEMBER WHO IS NOT AFFECTED BY THE STORM TO BE A POINT OF CONTACT
- HAVE A WAY TO RECEIVE THE LATEST WEATHER UPDATES

DISASTER PLANNING FOR THOSE WITH DISABILITIES

WHAT YOU MAY NEED:

- AT LEAST A WEEK-LONG SUPPLY OF PRESCRIPTION MEDICATION
- A COMPLETE LIST OF ALL MEDICATIONS WITH DOSAGE AND ALLERGIES



- DESCRIPTIONS OF REQUIRED ACCOMMODATIONS, MEDICAL CONDITIONS AND/OR FUNCTIONAL NEEDS
- COPIES OF MEDICAL INSURANCE AND MEDICARE CARDS
- EXTRA WHEELCHAIR BATTERIES AND/OR OXYGEN
- CONTACT INFORMATION FOR DOCTORS AND FAMILY MEMBERS WHO SHOULD BE NOTIFIED IF YOU'RE HURT
- HANDHELD ELECTRONIC DEVICES WITH HEADPHONES TO DECREASE AUDITORY DISTRACTIONS



DISASTER PLANNING FOR PETS



INCLUDE TRASH BAGS, CLEANING PRODUCTS, A LEASH AND PET FOOD TO YOUR DISASTER KIT





HAVE YOUR PET WEAR A COLLAR WITH IDENTIFICATION & RABIES TAGS



HAVE A CRATE AVAILABLE



MAKE COPIES OF IMPORTANT DOCUMENTS FROM YOUR VETERINARIAN



PREPARE YOUR HOME FOR A NATURAL DISASTER

TRIM TREES



Cut back tree limbs and branches so that they don't snap off in a windstorm and land on your home or a power line

INSPECT YOUR ROOF



Check your roof for damaged areas that may need to be repaired or replaced

CHECK WINDOWS AND DOORS



Ensure all windows and doors are sealed properly

CLEAN GUTTERS



Remove debris from gutters and downspouts so that rain can flow freely off of your roof

INSURANCE

- REVIEW YOUR INSURANCE POLICY TO MAKE SURE YOU HAVE ADEQUATE COVERAGE AND THAT YOU KNOW YOUR DEDUCTABLE
- MAKE A PROPERTY INVENTORY LIST OF YOUR VALUABLES, FURNITURE, ELECTRONICS, ETC. AND TAKE PICTURES
- HAVE COPIES OF IMPORTANT DOCUMENTS LIKE INSURANCE POLICIES, MORTGAGES AND TITLES IN YOUR DISASTER SUPPLY KIT
- A STANDARD HOMEOWNERS INSURANCE POLICY DOES NOT COVER FLOOD DAMAGE!

We encourage homeowners to purchase flood insurance separately





PREPARE FOR PROLONGED POWER OUTAGES

TIPS BEFORE THE STORM



TAKE TIME TO FULLY CHARGE YOUR CELL PHONE

A portable phone charger is a great resource to have when the power goes out. If you have one, make sure it is fully charged as well.

HAVE BATTERIES AND FLASHLIGHTS ON HAND



Provide a flashlight to every member of your household



HAVE A PLAN FOR HOW YOU WILL USE MEDICAL DEVICES POWERED BY ELECTRICITY

DETERMINE AN ALTERNATE WAY TO KEEP REFRIGERATED MEDICATIONS COLD





STOCK UP ON NON-PERISHABLE FOOD AND WATER

MAKE SURE YOU HAVE CASH ON HAND



TIPS AFTER THE STORM

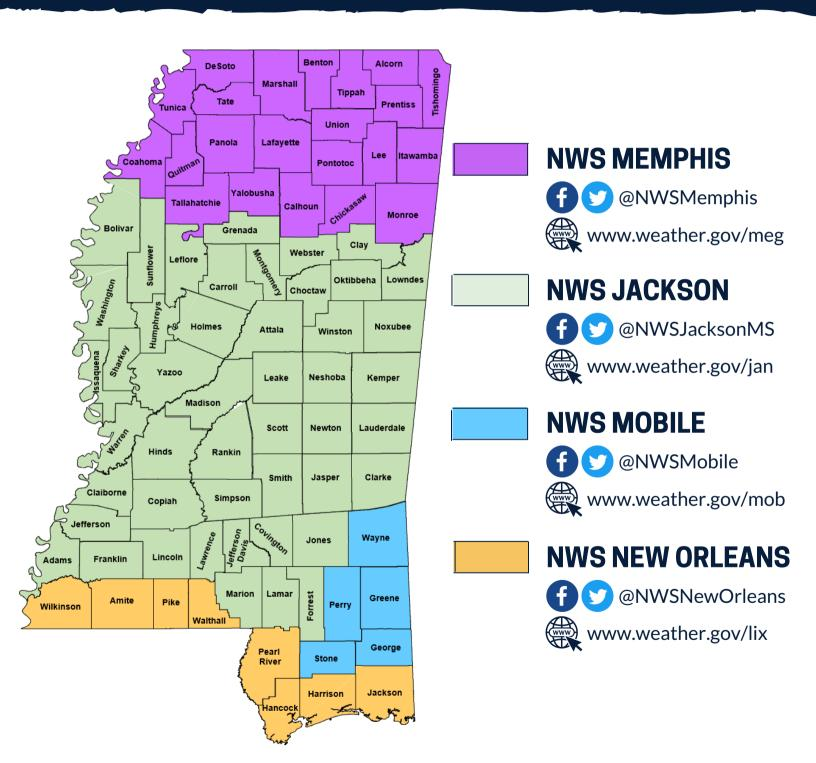
KEEP FREEZERS AND REFRIGERATORS CLOSED

A refrigerator can keep food cold for about 4 hours and a full freezer will keep the temperature for about 48 hours. Use coolers with ice if necessary.

- ONLY USE GENERATORS OUTDOORS
- DO NOT USE A GAS STOVE TO HEAT YOUR HOME
- DISCONNECT ELECTRONICS TO PROTECT FROM SURGES
- দ STAY AWAY FROM FALLEN POWER LINES

NATIONAL WEATHER SERVICE OFFICES ACROSS MISSISSIPPI

WHICH OFFICE COVERS YOUR COUNTY?



HURRICANES



5 HURRICANE HAZARDS



WINDS from hurricanes can exceed 150 mph depending on the strength of the storm and can cause major damage to buildings and uproot trees.

STORM SURGE is water pushed ashore by the winds of a tropical cyclone. During Hurricane Katrina, the recorded storm surge in Mississippi was over 27 feet.





INLAND FLOODING is a result of heavy, persistent rain from a hurricane. It can occur far from the coast and long after landfall.

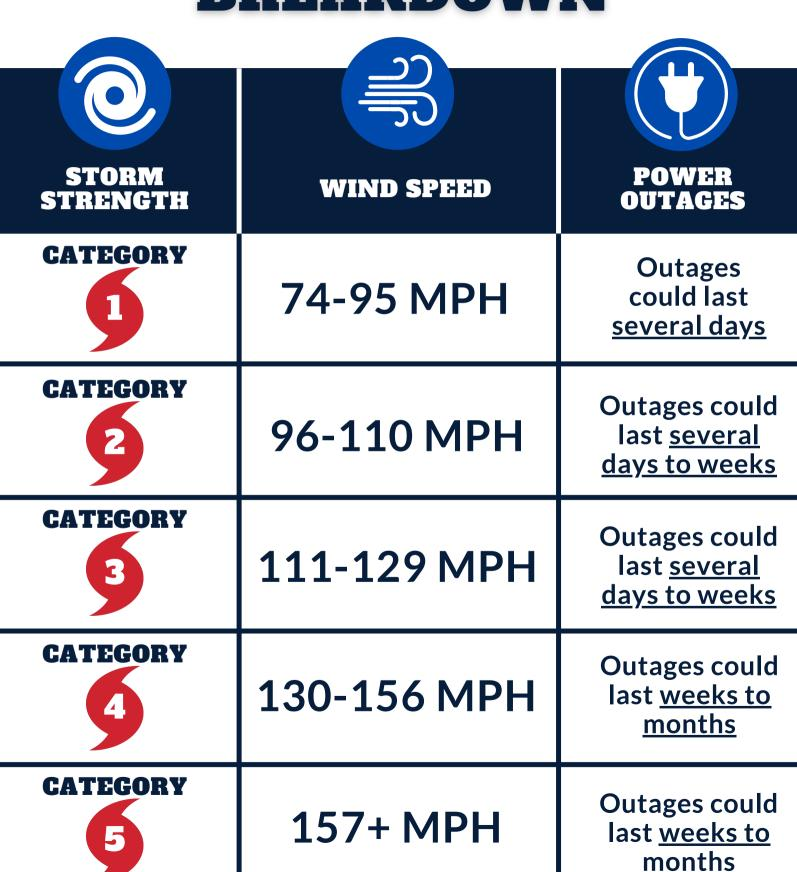
TORNADOES are commonly spawned by landfalling hurricanes. These tornadoes develop very quickly and can result in damage far away from the center.





RIP CURRENTS are strong channels of water flowing away from the shore and can develop even when a tropical system is hundreds of miles offshore.

SAFFIR-SIMPSON SCALE BREAKDOWN



WATCHES & WARNINGS FOR TROPICAL SYSTEMS



ISSUED 48
HOURS AHEAD
OF ANTICIPATED
ONSET

ISSUED 36
HOURS AHEAD
OF PREDICTED
ONSET

WATCH

WARNING

STORM SURGE:

Life threatening inundation from rising water moving on shore

STORM SURGE WATCH

<u>POSSIBILITY</u> OF LIFE-THREATENING STORM SURGE

STORM SURGE WARNING

LIFE-THREATENING STORM SURGE IS EXPECTED

TROPICAL STORM:

A tropical cyclone with sustained winds ranging from 39-73 mph

TROPICAL STORM WATCH

TROPICAL STORM CONDITIONS ARE POSSIBLE

TROPICAL STORM WARNING

TROPICAL STORM CONDITIONS ARE EXPECTED

HURRICANE:

A tropical cyclone with sustained winds greater than 74 mph

HURRICANE WATCH

HURRICANE CONDITIONS ARE POSSIBLE

HURRICANE WARNING

HURRICANE CONDITIONS ARE EXPECTED

ACTIONS:

- Prepare your home
- Review your evacuation plan
- Organize your disaster preparedness kit
- Stay up to date with the weather forecast

ACTIONS:

- Finish storm preparations
- Evacuate if directed by local officials
- Make sure your disaster preparedness kit is ready to go



EVACUATION TIPS

BEFORE

- KNOW WHERE YOU WILL GO WHETHER IT IS A FAMILY MEMBER'S HOUSE, A SHELTER OR A HOTEL
- REVIEW YOUR PRIMARY EVACUATION ROUTE AND HAVE A SECONDARY ROUTE PLANNED JUST IN CASE (an evacuation map can be found on page 36)
- MAKE ARRANGEMENTS FOR YOUR PETS
 *Pets are NOT allowed in most shelters
- SEEK INFORMATION FROM LOCAL OFFICIALS REGARDING ROAD CLOSURES AND ADDITIONAL EMERGENCY INFORMATION
- FILL UP YOUR GAS TANK
 AND HAVE CASH ON HAND

ON THE ROAD



A GPS may misdirect you to roads that are closed

TUNE TO LOCAL RADIO STATIONS FOR EMERGENCY INFORMATION UPDATES

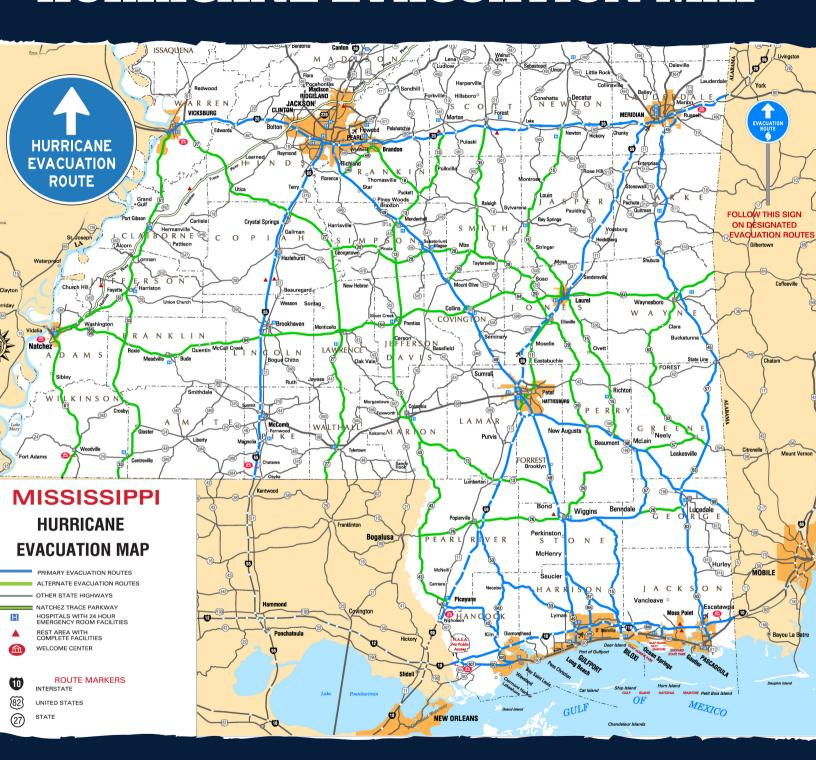
FM Radio Stations:

- Biloxi 90.3
- Bude 88.9
- Meridian 88.1
- Jackson 91.3
- Greenwood 90.9





MISSISSIPPI'S HURRICANE EVACUATION MAP





DOWNLOAD the FREE MDOT Traffic Mobile App from the App Store or Google Play

SEVERE STORIS



SEVERE STORM HAZARDS



A TORNADO is a violent rotating column of air that can have wind speeds over 200 mph. Tornadoes can destroy buildings, flip cars, and create deadly flying debris.

LIGHTNING is a giant spark of electricity that occurs in all thunderstorms. On average, the United States experiences about 25 million lightning strikes a year.





HAIL is a type of precipitation consisting of solid ice that forms inside severe thunderstorms. Hailstones can be as small as a pea or as large as a grapefruit.

FLASH FLOODING is caused by heavy or excessive rainfall in a short period of time. Six inches of fast-moving water can knock a person off his or her feet.





DAMAGING WINDS that are not associated with rotation are called 'straight-line' winds and can exceed 100 mph. Straight-line winds can be just as destructive as tornadoes.

FLOOD SAFETY TIPS

PREPARING BEFORE -

NOW YOUR AREA'S FLOOD RISK Determine your flood risk by visiting www.msc.fema.gov or scan the QR code



► IF YOU LIVE IN A FLOOD-PRONE AREA, PURCHASE FLOOD INSURANCE

Flood insurance is NOT included in your homeowner's policy

- TAKE PHOTOS OF IMPORTANT POSSESSIONS
- CLEAN YOUR DRAINS & GUTTERS REGULARLY



TURN ON YOUR CELL PHONE'S WIRELESS EMERGENCY ALERT NOTIFICATIONS

STAYING SAFE DURING

- HEED EVACUATION ORDERS FROM LOCAL OFFICIALS
- STAY UP TO DATE WITH THE LATEST WEATHER FORECAST
- **W** DON'T TOUCH ELECTRICAL EQUIPMENT IF IT IS WET
- NEVER DRIVE THROUGH FLOODED WATERS AND AROUND BARRICADES!





SEVERE THUNDERSTORM — RISK CATEGORIES —

STAYING AHEAD OF THE STORMS

SEVERE RISK CATEGORIES

DEFINITION OF RISK POSSIBLE HAZARDS

LEVEL 1 'MARGINAL' RISK

ISOLATED SEVERE THUNDERSTORMS ARE POSSIBLE

- Winds 40-60 mph
- Hail up to 1"
- Low tornado risk

Limited in duration

LEVEL 2 'SLIGHT' RISK SEVERE
THUNDERSTORMS
ARE POSSIBLE

- One or two tornadoes
- Reports of strong winds
- Hail ~ 1", isolated 2"

Short-lived storms

LEVEL 3 'ENHANCED' RISK NUMEROUS SEVERE THUNDERSTORMS ARE POSSIBLE

- A few tornadoes
- Several reports of wind damage
- Damaging hail 1-2"

LEVEL 4 'MODERATE' RISK WIDESPREAD SEVERE THUNDERSTORMS ARE LIKELY

- Strong tornadoes
- Widespread wind damage
- Destructive hail 2"+

LEVEL 5 'HIGH' RISK WIDESPREAD SEVERE THUNDERSTORMS ARE EXPECTED

- Tornado outbreak
- Extreme wind damage
- Destructive hail 2"+

Long-lived & very intense

Days ahead of a severe weather event, meteorologists will share convective outlook graphics. This graphic displays up to five different colors representing risk levels of an upcoming severe weather event.

WATCHES & WARNINGS FOR SEVERE WEATHER



ISSUED HOURS
AHEAD OF
POSSIBLE
STORMS

ISSUED MINUTES

AHEAD OF IMMINENT STORMS

WATCH

WARNING

SEVERE THUNDERSTORM:

Capable of producing winds of at least 58 mph, 1 inch hail or greater and a tornado

SEVERE THUNDERSTORM WATCH

CONDITIONS ARE FAVORABLE FOR SEVERE STORMS TO DEVELOP

SEVERE THUNDERSTORM WARNING

A SEVERE STORM HAS FORMED AND IS IMMINENT

TORNADO:

A violent, rotating column of air with winds ranging from 65 to over 200 mph

TORNADO WATCH

CONDITIONS ARE
<u>FAVORABLE</u> FOR
TORNADOES TO DEVELOP

TORNADO WARNING

A TORNADO HAS FORMED AND IS <u>IMMINENT</u>

FLASH FLOOD:

Caused by heavy or excessive rainfall in a short period of time

FLASH FLOOD WATCH

CONDITIONS ARE FAVORABLE FOR FLASH FLOODING TO OCCUR

FLASH FLOOD WARNING

DANGEROUS FLASH FLOODING IS <u>OCCURING</u>

HAVE MULTIPLE WAYS TO RECEIVE WARNINGS!

ACTIONS:

- Remain alert
- Review your severe weather plan
- Monitor weather conditions

ACTIONS:

- Take action immediately!
- Seek shelter in an interior room of a sturdy structure away from windows

HAVE MULTIPLE WAYS TO RECEIVE WARNINGS







NOAA WEATHER RADIO

LOCAL TV & RADIO

OUTDOOR SIRENS







WIRELESS EMERGENCY ALERTS

WEATHER APPS

WHERE TO GO DURING A TORNADO WARNING

- SEEK SHELTER INSIDE IMMEDIATELY IN A BASEMENT OR STORM SHELTER
- IF YOU DON'T HAVE A BASEMENT OR STORM SHELTER, MOVE TO AN INTERIOR ROOM OF A STURDY STRUCTURE ON THE LOWEST LEVEL WITH NO WINDOWS TO THE OUTSIDE
- EXTERIOR ROOMS WITH WINDOWS OR DOORS TO THE OUTSIDE ARE <u>NOT</u> SAFE
- ROOMS ON THE TOP OR SECOND FLOOR ARE NOT SAFE

DO NOT LEAVE YOUR SAFE PLACE UNTIL THE TORNADO WARNING HAS EXPIRED FOR YOUR AREA!

ADDITIONAL HAZARDS



EARTHQUAKES

EARTHQUAKES IN MISSISSIPPI

Although the number of earthquakes known to have occurred within the state are small, we have been affected by numerous shocks in neighboring states specifically along the New Madrid Seismic Zone.

Northwest Mississippi is at highest risk for impacts from earthquakes along the New Madrid Seismic Zone.



NEW MADRID SEISMIC ZONE IMPACTED AREAS

WHAT TO DO DURING AN EARTHQUAKE

INSIDE:

- 1 DROP TO THE GROUND
- **COVER UNDER A TABLE**
- B HOLD ON UNTIL SHAKING STOPS

Stay away from glass, windows and anything that could fall.

₹



COVER! HOLD ON!

OUTSIDE:

- ✓ STAY OUTDOORS
- MOVE AWAY FROM BUILDINGS, STREET LIGHTS, POWER LINES AND BRIDGES

IN A VEHICLE:

- STOP AS QUICKLY AS POSSIBLE AND REMAIN INSIDE YOUR VEHICLE
- AVOID STOPPING NEAR BUILDINGS, POWER LINES, TREES OR OVERPASSES

WINTER WEATHER



EXTREME COLD paired with brisk winds can result in dangerously cold wind chill values and ultimately lead to frostbite and hypothermia.

SNOW is frozen precipitation in the form of ice crystals. The weight of snow can cause roofs to collapse and result in power outages and dangerous roads.





ICE can accumulate when there is freezing rain, which occurs when raindrops freeze on contact with the surface.

EPARING FOR WINTER ST

- STOCK UP ON NON-PERISHABLE FOOD Keep a supply of bottled water available also
- MAKE PLANS TO STAY OFF THE ROADS If you must drive, make sure you have an emergency supply kit in your car
- **STORM** PREPARE FOR POWER OUTAGES
 - Have flashlights with extra batteries on hand, keep your cell phone charged and have blankets to help you stay warm

COLD WEATHER TIPS FOR YOUR PETS

- DURING DANGEROUS COLD, BRING PETS INSIDE!
- IF YOU CAN'T BRING YOUR PETS INSIDE, PROVIDE THEM WITH A WARM SHELTER THAT HAS A SOLID FLOOR, THREE SIDES AND A FLAP DOOR COVERING
- GIVE YOUR PET EXTRA FOOD AND FRESH WATER THAT ISN'T FROZEN

If your pet is whining, shivering or stops moving, bring him/her inside immediately! These are signs of hypothermia.





SEAL WINDOWS & DOORS

Use caulking to seal windows and weather stripping for doors.

/ INSULATE PIPES

Insulate all pipes in laundry room, bathroom and kitchen.

TEST SMOKE ALARMS

House fires pose a risk when alternate heating sources are used.

/ INSPECT ATTIC INSULATION

If your attic and crawlspaces aren't already insulated, consider installing it.

EXTREME HEAT

A HEAT WAVE IS A PERIOD OF ABNORMALLY HOT AND HUMID WEATHER GENERALLY LASTING MORE THAN TWO DAYS. EXTREME HEAT IS RESPONSIBLE FOR THE HIGHEST NUMBER OF ANNUAL DEATHS AMONG ALL WEATHER-RELATED HAZARDS!

HEAT SAFETY TIPS

LIMIT YOUR TIME OUTSIDE IF POSSIBLE

If you have to be outside for an extended period of time, take frequent breaks in the shade & wear loose clothing



<u>🚵 NEVER</u> LEAVE PEOPLE OR PETS IN A HOT CAR



REVIEW SIGNS OF HEAT-RELATED ILLNESS

Scan the OR code to learn more about the symptoms

Scan the QR code to learn more about the symptoms and how to treat heat exhaustion and heat stroke



NWS Heat Index Temperature (°F)															
80	82	84	86	88	90	92	94	96	98	100	102	104	106	108	110
80	81	83	85	88	91	94	97	101	105	109	114	119	124	130	136
80	82	84	87	89	93	96	100	104	109	114	119	124	130	137	
81	83	85	88	91	95	99	103	108	113	118	124	131	137		
81	84	86	89	93	97	101	106	112	117	124	130	137			
82	84	88	91	95	100	105	110	116	123	129	137				
82	85	89	93	98	103	108	114	121	128	136					
83	86	90	95	100	105	112	119	126	134						
84	88	92	97	103	109	116	124	132							
84	89	94	100	106	113	121	129								
85	90	96	102	110	117	126	135							4	
86	91	98	105	113	122	131								no	IAA
86	93	100	108	117	127										-)
87	95	103	112	121	132										200
	80 80 81 81 82 83 84 84 85 86	80 82 80 81 80 82 81 83 81 84 82 84 82 85 83 86 84 88 84 89 85 90 86 91 86 93	80 82 84 80 81 83 80 82 84 81 83 85 81 84 86 82 84 88 82 85 89 83 86 90 84 88 92 84 89 94 85 90 96 86 91 98 86 93 100	80 82 84 86 80 81 83 85 80 82 84 87 81 83 85 88 81 84 86 89 82 84 88 91 82 85 89 93 83 86 90 95 84 88 92 97 84 89 94 100 85 90 96 102 86 91 98 105 86 93 100 108	80 82 84 86 88 80 81 83 85 88 80 82 84 87 89 81 83 85 88 91 81 84 86 89 93 82 84 88 91 95 82 85 89 93 98 83 86 90 95 100 84 88 92 97 103 84 89 94 100 106 85 90 96 102 110 86 91 98 105 113 86 93 100 108 117	80 82 84 86 88 90 80 81 83 85 88 91 80 82 84 87 89 93 81 83 85 88 91 95 81 84 86 89 93 97 82 84 88 91 95 100 82 85 89 93 98 103 83 86 90 95 100 105 84 88 92 97 103 109 84 89 94 100 106 113 85 90 96 102 110 117 86 91 98 105 113 122 86 93 100 108 117 127	80 82 84 86 88 90 92 80 81 83 85 88 91 94 80 82 84 87 89 93 96 81 83 85 88 91 95 99 81 84 86 89 93 97 101 82 84 88 91 95 100 105 82 85 89 93 98 103 108 83 86 90 95 100 105 112 84 88 92 97 103 109 116 84 89 94 100 106 113 121 85 90 96 102 110 117 126 86 91 98 105 113 122 131 86 93 100 108 117	80 82 84 86 88 90 92 94 80 81 83 85 88 91 94 97 80 82 84 87 89 93 96 100 81 83 85 88 91 95 99 103 81 84 86 89 93 97 101 106 82 84 88 91 95 100 105 110 82 85 89 93 98 103 108 114 83 86 90 95 100 105 112 119 84 88 92 97 103 109 116 124 84 89 94 100 106 113 121 129 85 90 96 102 110 117 126 135 86 91 <th>80 82 84 86 88 90 92 94 96 80 81 83 85 88 91 94 97 101 80 82 84 87 89 93 96 100 104 81 83 85 88 91 95 99 103 108 81 84 86 89 93 97 101 106 112 82 84 88 91 95 100 105 110 116 82 85 89 93 98 103 108 114 121 83 86 90 95 100 105 112 119 126 84 89 97 103 109 116 124 132 84 89 94 100 106 113 121 129 85 90 96</th> <th>80 82 84 86 88 90 92 94 96 98 80 81 83 85 88 91 94 97 101 105 80 82 84 87 89 93 96 100 104 109 81 83 85 88 91 95 99 103 108 113 81 84 86 89 93 97 101 106 112 117 82 84 88 91 95 100 105 110 116 123 82 85 89 93 98 103 108 114 121 128 83 86 90 95 100 105 112 119 126 134 84 89 94 100 106 113 121 129 85 90 96 <td< th=""><th>80 82 84 86 88 90 92 94 96 98 100 80 81 83 85 88 91 94 97 101 105 109 80 82 84 87 89 93 96 100 104 109 114 81 83 85 88 91 95 99 103 108 113 118 81 84 86 89 93 97 101 106 112 117 124 82 84 88 91 95 100 105 110 116 123 129 82 85 89 93 98 103 108 114 121 128 136 83 86 90 95 100 105 112 119 126 134 128 84 89 94 100</th><th>80 82 84 86 88 90 92 94 96 98 100 102 80 81 83 85 88 91 94 97 101 105 109 114 80 82 84 87 89 93 96 100 104 109 114 119 81 83 85 88 91 95 99 103 108 113 118 124 81 84 86 89 93 97 101 106 112 117 124 130 82 84 88 91 95 100 105 110 116 123 129 137 82 85 89 93 98 103 108 114 121 128 136 84 88 92 97 103 109 116 124 132 124</th><th>80 82 84 86 88 90 92 94 96 98 100 102 104 80 81 83 85 88 91 94 97 101 105 109 114 119 80 82 84 87 89 93 96 100 104 109 114 119 124 81 83 85 88 91 95 99 103 108 113 118 124 131 81 84 86 89 93 97 101 106 112 117 124 130 137 82 84 88 91 95 100 105 110 116 123 129 137 82 85 89 93 98 103 108 114 121 128 136 84 89 97 103 109</th><th>80 82 84 86 88 90 92 94 96 98 100 102 104 106 80 81 83 85 88 91 94 97 101 105 109 114 119 124 80 82 84 87 89 93 96 100 104 109 114 119 124 130 81 83 85 88 91 95 99 103 108 113 118 124 131 137 81 84 86 89 93 97 101 106 112 117 124 130 137 82 84 88 91 95 100 105 110 116 123 129 137 137 132 142 132 136 136 137 142 132 134 132 134 142 <</th><th>80 82 84 86 88 90 92 94 96 98 100 102 104 106 108 80 81 83 85 88 91 94 97 101 105 109 114 119 124 130 80 82 84 87 89 93 96 100 104 109 114 119 124 130 137 81 83 85 88 91 95 99 103 108 113 118 124 131 137 81 84 86 89 93 97 101 106 112 117 124 130 137 82 84 88 91 95 100 105 110 116 123 129 137 82 85 89 93 98 103 108 114 121 128<</th></td<></th>	80 82 84 86 88 90 92 94 96 80 81 83 85 88 91 94 97 101 80 82 84 87 89 93 96 100 104 81 83 85 88 91 95 99 103 108 81 84 86 89 93 97 101 106 112 82 84 88 91 95 100 105 110 116 82 85 89 93 98 103 108 114 121 83 86 90 95 100 105 112 119 126 84 89 97 103 109 116 124 132 84 89 94 100 106 113 121 129 85 90 96	80 82 84 86 88 90 92 94 96 98 80 81 83 85 88 91 94 97 101 105 80 82 84 87 89 93 96 100 104 109 81 83 85 88 91 95 99 103 108 113 81 84 86 89 93 97 101 106 112 117 82 84 88 91 95 100 105 110 116 123 82 85 89 93 98 103 108 114 121 128 83 86 90 95 100 105 112 119 126 134 84 89 94 100 106 113 121 129 85 90 96 <td< th=""><th>80 82 84 86 88 90 92 94 96 98 100 80 81 83 85 88 91 94 97 101 105 109 80 82 84 87 89 93 96 100 104 109 114 81 83 85 88 91 95 99 103 108 113 118 81 84 86 89 93 97 101 106 112 117 124 82 84 88 91 95 100 105 110 116 123 129 82 85 89 93 98 103 108 114 121 128 136 83 86 90 95 100 105 112 119 126 134 128 84 89 94 100</th><th>80 82 84 86 88 90 92 94 96 98 100 102 80 81 83 85 88 91 94 97 101 105 109 114 80 82 84 87 89 93 96 100 104 109 114 119 81 83 85 88 91 95 99 103 108 113 118 124 81 84 86 89 93 97 101 106 112 117 124 130 82 84 88 91 95 100 105 110 116 123 129 137 82 85 89 93 98 103 108 114 121 128 136 84 88 92 97 103 109 116 124 132 124</th><th>80 82 84 86 88 90 92 94 96 98 100 102 104 80 81 83 85 88 91 94 97 101 105 109 114 119 80 82 84 87 89 93 96 100 104 109 114 119 124 81 83 85 88 91 95 99 103 108 113 118 124 131 81 84 86 89 93 97 101 106 112 117 124 130 137 82 84 88 91 95 100 105 110 116 123 129 137 82 85 89 93 98 103 108 114 121 128 136 84 89 97 103 109</th><th>80 82 84 86 88 90 92 94 96 98 100 102 104 106 80 81 83 85 88 91 94 97 101 105 109 114 119 124 80 82 84 87 89 93 96 100 104 109 114 119 124 130 81 83 85 88 91 95 99 103 108 113 118 124 131 137 81 84 86 89 93 97 101 106 112 117 124 130 137 82 84 88 91 95 100 105 110 116 123 129 137 137 132 142 132 136 136 137 142 132 134 132 134 142 <</th><th>80 82 84 86 88 90 92 94 96 98 100 102 104 106 108 80 81 83 85 88 91 94 97 101 105 109 114 119 124 130 80 82 84 87 89 93 96 100 104 109 114 119 124 130 137 81 83 85 88 91 95 99 103 108 113 118 124 131 137 81 84 86 89 93 97 101 106 112 117 124 130 137 82 84 88 91 95 100 105 110 116 123 129 137 82 85 89 93 98 103 108 114 121 128<</th></td<>	80 82 84 86 88 90 92 94 96 98 100 80 81 83 85 88 91 94 97 101 105 109 80 82 84 87 89 93 96 100 104 109 114 81 83 85 88 91 95 99 103 108 113 118 81 84 86 89 93 97 101 106 112 117 124 82 84 88 91 95 100 105 110 116 123 129 82 85 89 93 98 103 108 114 121 128 136 83 86 90 95 100 105 112 119 126 134 128 84 89 94 100	80 82 84 86 88 90 92 94 96 98 100 102 80 81 83 85 88 91 94 97 101 105 109 114 80 82 84 87 89 93 96 100 104 109 114 119 81 83 85 88 91 95 99 103 108 113 118 124 81 84 86 89 93 97 101 106 112 117 124 130 82 84 88 91 95 100 105 110 116 123 129 137 82 85 89 93 98 103 108 114 121 128 136 84 88 92 97 103 109 116 124 132 124	80 82 84 86 88 90 92 94 96 98 100 102 104 80 81 83 85 88 91 94 97 101 105 109 114 119 80 82 84 87 89 93 96 100 104 109 114 119 124 81 83 85 88 91 95 99 103 108 113 118 124 131 81 84 86 89 93 97 101 106 112 117 124 130 137 82 84 88 91 95 100 105 110 116 123 129 137 82 85 89 93 98 103 108 114 121 128 136 84 89 97 103 109	80 82 84 86 88 90 92 94 96 98 100 102 104 106 80 81 83 85 88 91 94 97 101 105 109 114 119 124 80 82 84 87 89 93 96 100 104 109 114 119 124 130 81 83 85 88 91 95 99 103 108 113 118 124 131 137 81 84 86 89 93 97 101 106 112 117 124 130 137 82 84 88 91 95 100 105 110 116 123 129 137 137 132 142 132 136 136 137 142 132 134 132 134 142 <	80 82 84 86 88 90 92 94 96 98 100 102 104 106 108 80 81 83 85 88 91 94 97 101 105 109 114 119 124 130 80 82 84 87 89 93 96 100 104 109 114 119 124 130 137 81 83 85 88 91 95 99 103 108 113 118 124 131 137 81 84 86 89 93 97 101 106 112 117 124 130 137 82 84 88 91 95 100 105 110 116 123 129 137 82 85 89 93 98 103 108 114 121 128<

Likelihood of Heat Disorders with Prolonged Exposure or Strenuous Activity

Caution Extreme Cau

Extreme Caution

Danger

Extreme Danger

HEAT INDEX

THE HEAT INDEX IS WHAT THE TEMPERATURE FEELS LIKE TO THE HUMAN BODY WHEN RELATIVE HUMIDITY IS COMBINED WITH THE AIR TEMPERATURE.



RADIOL&GICAL PREPAREDNESS



GRAND GULF NUCLEAR STATION IN CLAIBORNE COUNTY IS THE LARGEST SINGLE-UNIT NUCLEAR POWER PLANT IN THE COUNTRY

NEARLY 20% OF MISSISSIPPI'S ELECTRICITY IS GENERATED BY THE GRAND GULF NUCLEAR STATION

The plant operates emission-free and prevents about 7 million metric tons of carbon dioxide from being emitted into the atmosphere annually.

WHAT TO DO IN THE CASE OF A NUCLEAR EMERGENCY

PEOPLE WITHIN THE 10 MILE EMERGENCY PLANNING ZONE NEAR THE GRAND GULF NUCLEAR STATION WILL BE NOTIFIED BY SIRENS, TONE-ALERT RECEIVERS AND/OR BROADCASTS ON RADIO OR TV

If you hear a siren, that does NOT necessarily mean that you should evacuate!



FOR EVACUATION ZONE ROUTES & INFO SCAN THE QR CODE

TURN ON THE RADIO TO ONE OF THE STATIONS BELOW AND LISTEN FOR EVACUATION OR SHELTER IN PLACE INSTRUCTIONS

Jackson/VicksburgFM 102.9	NatchezFM 95.1
JacksonFM 99.7	McCombFM 105.7
JacksonAM 620	Port GibsonFM 89.3
JacksonFM 91.3	VicksburgFM 100.5 & AM 1490

AFTER THE STORM



WHAT TO DO AFTER THE STORM

KEY SAFETY TIPS AFTER THE STORM

- STAY OFF THE ROADS UNLESS TRAVEL IS ABSOLUTELY NECESSARY
- IF YOU COME ACROSS FALLEN POWER LINES, STAY BACK AT LEAST 500 FEET AND DO NOT TOUCH THE LINES
- WHEN USING A GENERATOR, KEEP IT OUTSIDE. NEVER RUN A GENERATOR IN THE HOUSE OR GARAGE
- STAY OUT OF DAMAGED BUILDINGS AND WAIT TO RE-ENTER UNTIL IT'S DEEMED SAFE

HELP

WHO TO CALL:

- FOR LIFE-THREATENING SITUATIONS, CALL 911
- CALL YOUR LOCAL EMERGENCY MANAGEMENT AGENCY FOR RESOURCES OR HELP WITH SHELTER NEEDS Phone numbers can be found here: www.msema.org/county-ema/
- THOSE WITH DISABILITIES CAN CALL 'LIFE OF MS' AT 601-969-4009 OR 1-800-748-9398 (V/TDD) FOR HELP

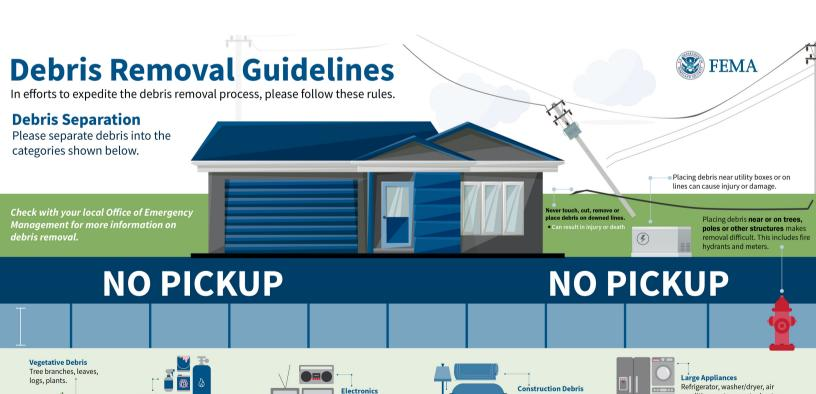


WHAT TO DO IF YOUR HOME IS DAMAGED

- TAKE PICTURES OF THE DAMAGE TO YOUR HOUSE AND ITS CONTENTS FOR INSURANCE PURPOSES
- CALL YOUR INSURANCE AGENT TO BEGIN THE PROCESS OF FILING A CLAIM
- REPORT THE DAMAGE TO LOCAL OFFICIALS:
 - 1 BY PHONE Call your County Emergency Management Agency Phone numbers can be found here: www.msema.org/county-ema/

<u>OR</u>

2 ONLINE - Use MEMA's 'Self Report' tool Find more details about how to self report on the next page



Television, computer,

stereo, phone, DVD player.

Hazardous Waste

Oil, battery, pesticide, paint,

cleaning supplies, compressed gas.

Building materials.

furniture, plumbing.

drywall, lumber, carpet,

conditioner, stove, water heater,

dishwasher. Do not leave doors

HOW TO SELF-REPORT STORM DAMAGE USING CRISIS TRACK

••••• Go to: msema.org/contact/crisistrack/ STEP 1 Click on the self-reporting link for the STEP 2 county where the damage occurred Select the emergency event that caused STEP 3 the damage from the drop-down menu **HOMEOWNERS: Select 'Residential** STEP 4 Damage' as the type of damage **BUSINESS OWNERS: Select** 'Commercial/Industrial Damage' as the type of damage Follow instructions and proceed to STEP 5 complete the remainder of the form When complete, click the 'Submit' STEP 6 button

MEMA'S SELF-REPORT TOOL SHOULD <u>ONLY</u> BE USED TO REPORT STRUCTURAL DAMAGE TO HOMES AND/OR BUSINESSES

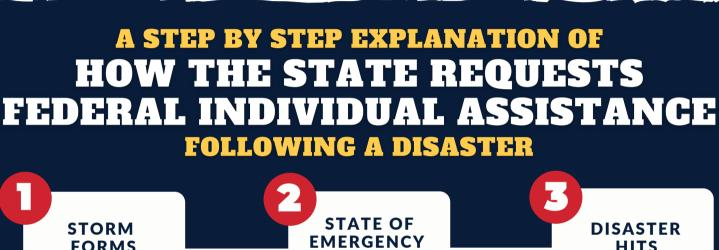
TIPS FOR SUBMITTING DAMAGE PHOTOS

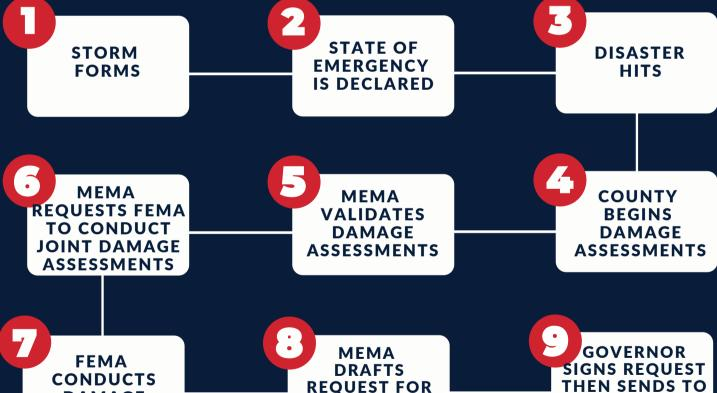
- **TAKE PHOTOS FROM EVERY SIDE/ANGLE OF THE STRUCTURE**
- MAKE SURE PHOTOS ARE CLEAR AND SHOW STRUCURAL DAMAGE
- FOR A FLOOD, SUMBIT PHOTOS OF THE WATER MARK ON THE WALL
- **DO NOT SUBMIT PHOTOS OF DAMAGE TO FENCES, CARPORTS ETC.**

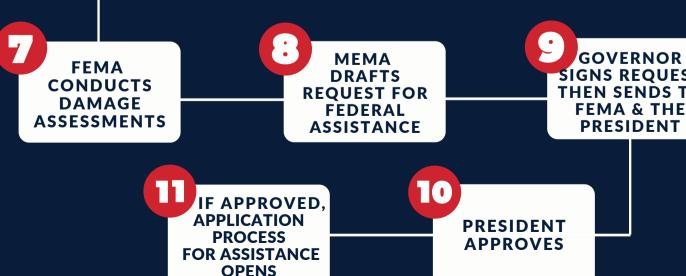
THIS IS NOT AN APPLICATION FOR ASSISTANCE!

RECOVERY FOLLOWING A DISASTER

Depending on the severity of a disaster and the extent of the damage, federal assistance <u>could</u> become available to homeowners, renters, business owners, local governments and/or certain private nonprofits. However, <u>federal assistance is not guaranteed!</u>







TYPES OF POSSIBLE FEDERAL ASSISTANCE FOLLOWING A DISASTER

FEMA INDIVIDUAL ASSISTANCE

WHO'S ELIGIBLE:

Individuals and families who sustained loss after a disaster for declared counties

HOW TO BECOME ELIGIBLE:

A Major Disaster Declaration for Individual Assistance must be declared by the President for your county following the disaster.

ASSISTANCE MAY INCLUDE:

- Grants to help pay for temporary housing
- Emergency home repairs
- Uninsured or underinsured personal property losses
- Medical expenses cause by the disaster
- Other serious disasterrelated expenses

FEMA PUBLIC ASSISTANCE

WHO'S ELIGIBLE:

Local and state governments as well as certain nonprofits for declared counties

 FEMA can provide up to 75% reimbursement for eligible costs

HOW TO BECOME ELIGIBLE:

A Major Disaster Declaration for Public Assistance must be declared by the President for your county following the disaster.

ASSISTANCE MAY INCLUDE:

- Emergency protective measures
- Debris removal
- Infrastructure repairs or replacement needed due to disaster-related damage

TYPES OF POSSIBLE FEDERAL ASSISTANCE FOLLOWING A DISASTER



SBA HOME DISASTER LOANS

WHO'S ELIGIBLE:

Homeowners/renters who sustained damage & live in an SBA disaster-declared county.

HOW TO BECOME ELIGIBLE:

The Small Business

Administration must approve a disaster declaration for your county following the disaster.

HOW CAN THE LOAN BE USED?

Can be used to repair or replace disaster-damaged real estate and/or personal property

LOAN AMOUNT LIMITS:

Up to \$200,000 for repair/replacement of real estate and up to \$40,000 for personal property



WHO'S ELIGIBLE:

Businesses and private nonprofits that sustained damage in an SBA disaster declared county.

HOW TO BECOME ELIGIBLE:

The Small Business

Administration must approve a disaster declaration for your county following the disaster.

HOW CAN THE LOAN BE USED?

Can be used to repair or replace disaster-damaged property owned by the business including real estate and inventories

LOAN AMOUNT LIMITS:

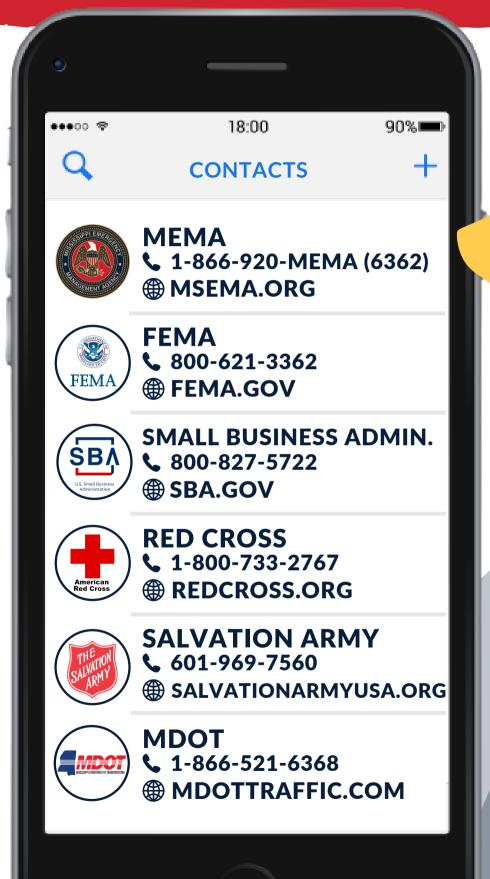
Up to \$2 million for businesses and private nonprofits

Visit: sba.gov/funding-programs/disaster-assistance for more information

CONTACTS



IMPORTANT CONTACT INFORMATION





COUNTY EMERCENCY

	MANAGE	MENT A	GENCY
COUNTY	PHONE NUMBER	COUNTY	PHONE NIIMRER

ADAMS

CLARKE

601-442-7021

ALCORN 662-286-7737

AMITE 601-657-1011 **ATTALA**

662-289-5322

BOLIVAR 662-843-2300

CALHOUN 662-983-0257

CARROLL 662-237-9268

CHICKASAW 662-448-1012

CHOCTAW 662-285-9705

CLAIBORNE

601-437-4684

601-776-2256

BENTON 662-224-6338

DESOTO

CLAY

COAHOMA

COPIAH

COVINGTON

FORREST

FRANKLIN

GEORGE

GREENE

GRENADA

HANCOCK 228-255-0942

662-494-2088

662-624-3041

601-894-1658

601-765-6687

662-469-8017

601-544-5911

601-384-1720

601-947-7557

601-394-5627

662-226-1076

HARRISON

228-865-4002



COUNTY EMERGENCY

MANAGE	MENT A CACT L	
PHONE		PHONE

NUMBER

COUNTY

NUMBER

HINDS

601-960-1476

LAMAR

601-794-5378

HOLMES

662-235-5126

LAUDERDALE

601-482-9852

HUMPHREYS

662-907-1960

662-247-0457

LAWRENCE

601-587-7664

ISSAQUENA

662-862-5600

LEE

LEAKE

601-267-5757

ITAWAMBA

662-432-2950

JACKSON

228-769-3111

LEFLORE

662-453-1428

JASPER

601-764-3800

LINCOLN

601-833-8561

JEFFERSON

601-786-8422

LOWNDES

662-329-5110

JEFFERSON DAVIS

601-792-5377

601-527-2393

662-234-5667

MADISON

601-859-4188

JONES

KEMPER

LAFAYETTE

601-649-3535

MARION

601-736-9627

MARSHALL

MONROE

662-551-6146 662-369-3683



COUNTY EMERGENCY

RANKIN

SCOTT

SHARKEY

SIMPSON

SMITH

STONE

SUNFLOWER

TALLAHATCHIE

TATE

	IANAGE CON1	ANAGEMENT AGENCY CONTACT LIST					
COUNTY	PHONE NUMBER	COUNTY	PHONE NUMBER				
MONTGOMERY	662-283-1121	QUITMAN	662-326-7909				

MBCI

662-283-1121

662-726-5111

662-338-1076

662-487-2430

601-795-3058

601-964-8474

601-684-3564

601-656-0620

NESHOBA 601-656-3121

NEWTON 601-635-4301

NOXUBEE

OKTIBBEHA

PANOLA

PEARL RIVER

PERRY

PRENTISS

PIKE

PONTOTOC

662-509-8585 662-728-8198

TIPPAH TISHOMINGO

662-562-5012

662-587-0325

662-326-7909

601-825-1499

601-469-4100

662-873-4355

601-847-3434

601-782-9151

601-928-3077

662-887-6253

662-647-2540

662-423-7028



COUNTY EMERGENCY MANAGEMENT AGENCY CONTACT LIST

COUNTY

PHONE NUMBER

TUNICA

662-363-4012

UNION

662-534-1992

WALTHALL

601-827-5116

WARREN

601-636-1544

WASHINGTON

662-335-1945

WAYNE

601-735-2184

WEBSTER

662-552-7007

WILKINSON

601-645-2828

WINSTON

662-773-3651

YALOBUSHA

662-675-2556

YAZOO

662-746-1569

DISASTER SUPPLY KIT CHECKLIST

3 gallons of water per person
Peanut butter
Dried or canned meats
Crackers
granola bars/dry cereal
Canned food
Flashlight & batteries
Pet food
First aid kit
L
tygiene Items

ADDITIONAL DISASTER SUPPLY KIT ITEMS

weather radio
Extra cash
Copies of medical, home &
car insurance documents
Birth certificates
Social security card
Marriage license
Passport
waterproof bag for
waterproof bag for important documents
•
Can opener



MISSISSIPPI EMERGENCY MANAGEMENT AGENCY



PREPARING FOR TOMORROW'S DISASTERS TODAY

